# Managing feral cats in northern New South Wales

**Jaime Heiniger,** Rebecca Cherubin, Heath Milne, Jessica Bettega, Christie O'Halloran, Georgia Smith, Elly Gooch, Rebecca Stone, Olivia Kimber, Annalie Dorph, Abby Hine and Guy Ballard





Department of Primary Industries



## **Acknowledgement of Country**

- We thank the Wiradjuri people for hosting us on their lands and acknowledge the many Traditional Owners we work with across Australia, and their continuing connection to and stewardship of land, sea and community.
- All members of our research team pay our respects to Traditional Owners, their cultures and to their Ancestors and Elders.
- Our Indigenous research partnerships are a valued and respected component of National Environmental Science Program research, as well as those of the NSW State Government and the University of New England.

#### **Context: Feral cats in Australia**

- Feral cats occupy >99.8% of the continent
- 2.1 6.3 million feral cats in Australia
- Predation by feral cats was a factor in 22 mammal extinctions in Australia
- Predation by feral cats a KTP in NSW + nationally
- Currently there is no effective broadscale control tool for feral cats in NSW



## The NSW Feral Cat Project

A five year project (2020 – 2025) to develop effective strategies for managing feral cats.

- Operate in 3 eco-regions North (Armidale), West (Orange), South (Merimbula)
- ► Three to four x 20,000 ha sites in each eco-region, including treatment and niltreatment sites.



### Project design

Before-after-control-impact experimental design

- ► Apply an additional aerial baiting program each year in winter
- Assess safety for native fauna
- Assess efficacy 'against' feral cats (and red foxes)





2020 Baseline

2021 Local baits

2022 Wild dog baits

> 2023 Fox Baits

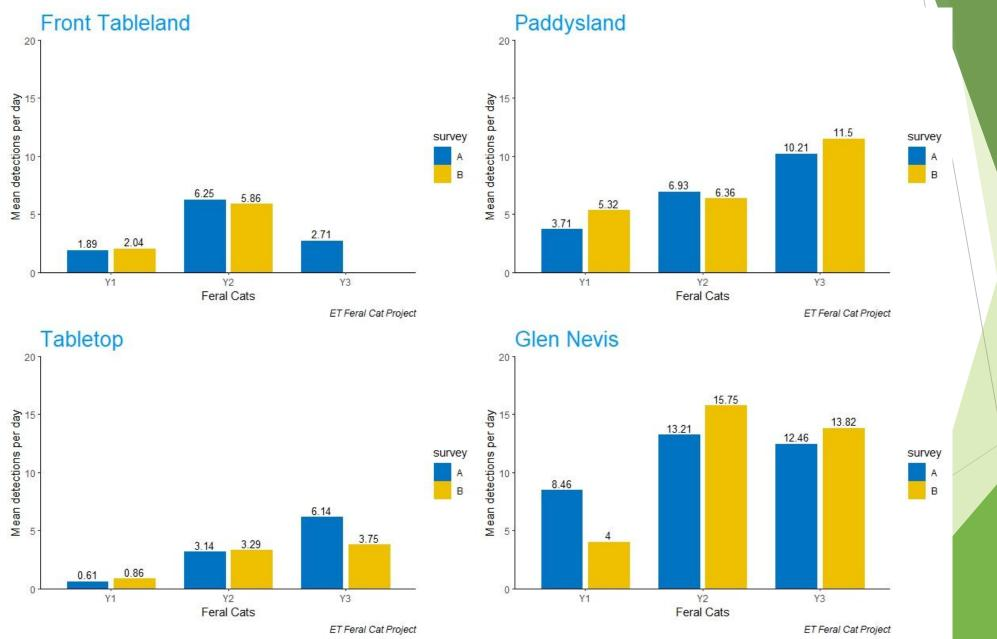
2024 Eradicat?

## Monitoring in the North

- Camera trap arrays monitor predator and prey populations at each site
  - ▶ 30 on-trail predator cameras year round
  - 25 lured quoll cameras year round
  - ▶ 75 lured prey cameras 2 surveys per year
- Live trapping
  - Abundance
  - ► GPS collars

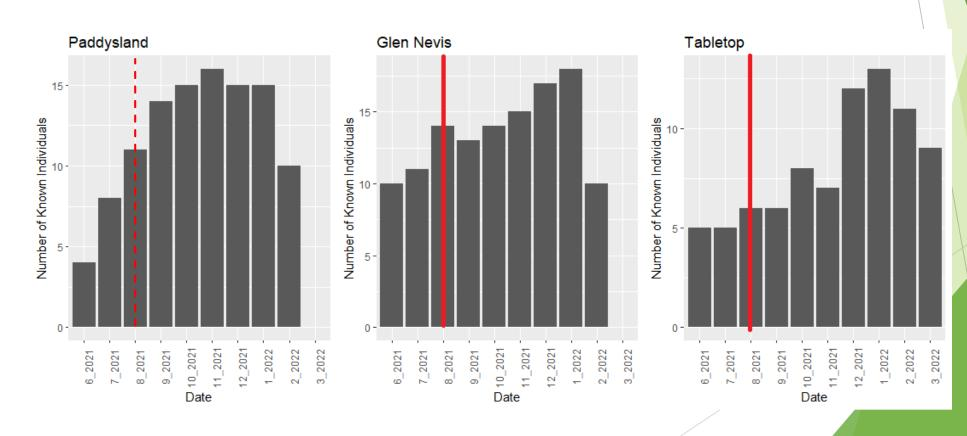


# **Preliminary results: feral cats**

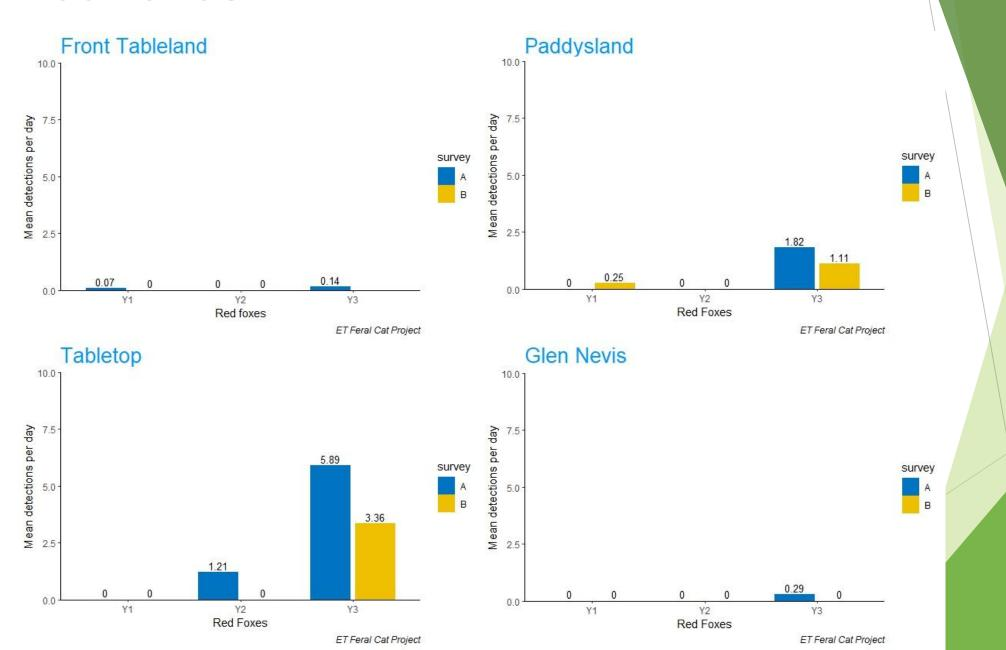


## Individual ID of cats

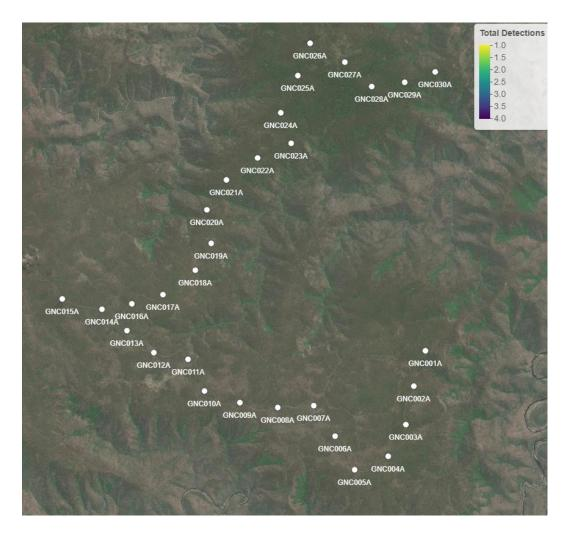
- ► Paddysland 28 individuals
- Glen Nevis 26 Individuals
- ► Tabletop 28 individuals



#### **Red foxes**

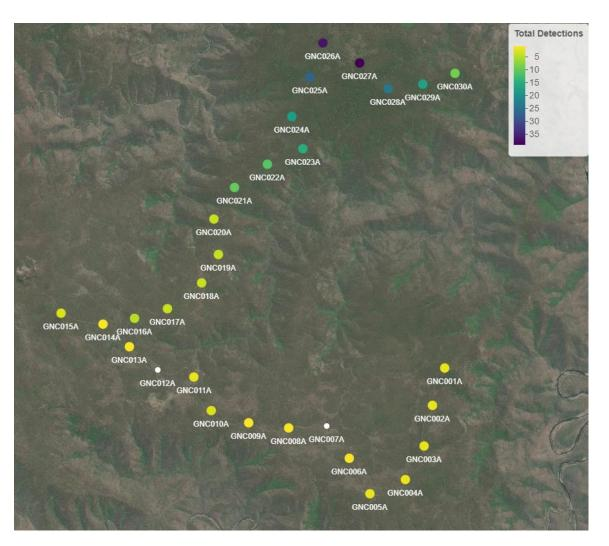


# Foxes – Glen Nevis London Bridge





# Wild dogs – Glen Nevis London Bridge 2020



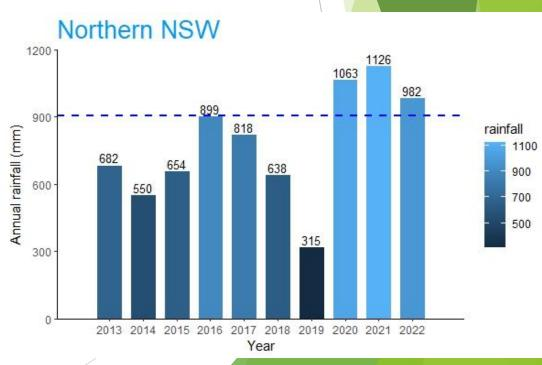
2022



# Why are cats hard to control?

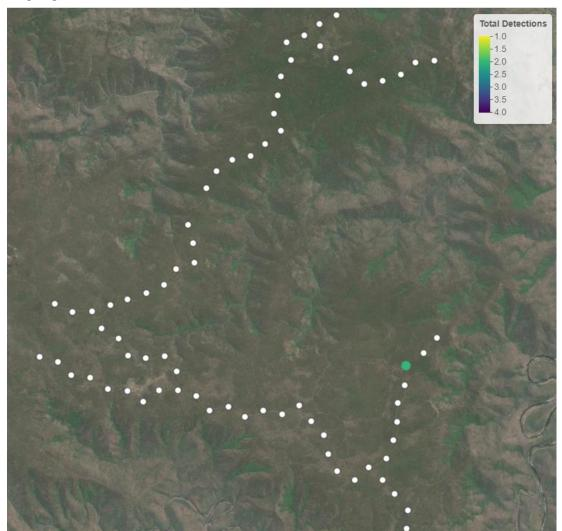
- Wrong baits?
- High prey densities?



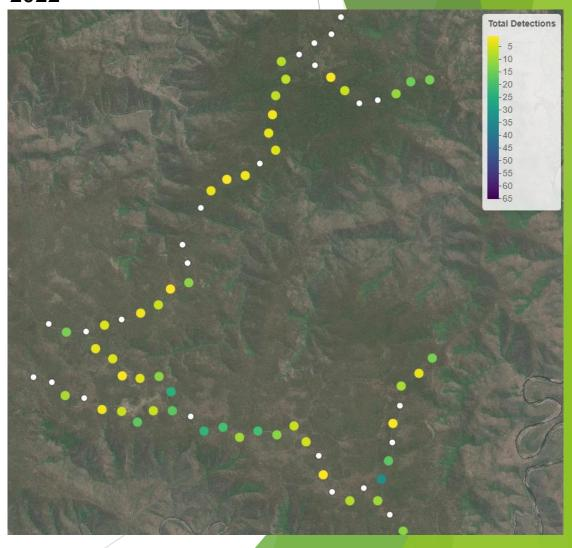


# Long nosed bandicoots – Glen Nevis London Bridge

2020

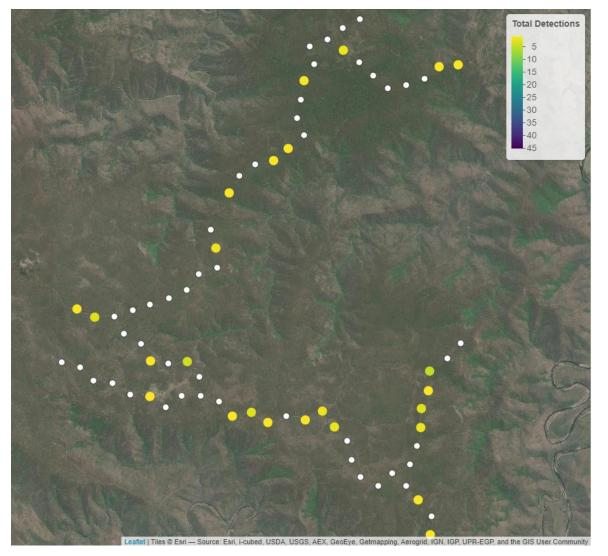


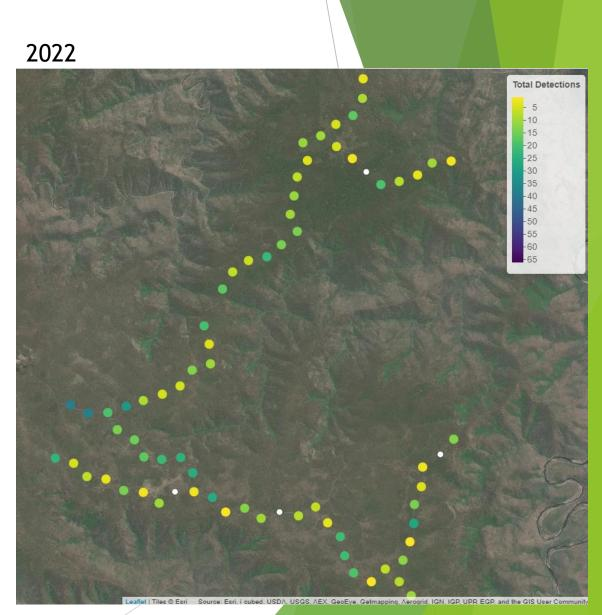
2022



# Small mammals- Glen Nevis London


Bridge 2020





# What next?

- Eradicat baiting trials
  - Feral cat specific bait from WA
  - 20g bait with 4.5mg of 1080
  - 3,871 non-toxic baits were dropped at our Tabletop study site on 1 August 2023
  - ▶ 120 baits were monitored using camera traps
  - ▶ 96 whisker samples were taken from target species to understand uptake
  - Can we safely attempt a toxic trial next year?





# Acknowledgements

- NSW Environmental Trust
- NSW National Parks and Wildlife Service
- NSW Department of Primary Industries
- Resilient Landscapes NESP Hub
- Local Land Services NSW
- University of New England
- Technical staff and research students
- Neighbours, collaborators and community research partners









